



# REGIONAL SPECIALISED METEOROLOGICAL CENTRE-TROPICAL CYCLONES, NEW DELHI SPECIAL TROPICAL WEATHER OUTLOOK

## **DEMS-RSMC TROPICAL CYCLONES NEW DELHI DATED 23.05.2021**

SPECIAL TROPICAL WEATHER OUTLOOK FOR NORTH INDIAN OCEAN (THE BAY OF BENGAL AND ARABIAN SEA) VALID FOR NEXT 120 HOURS ISSUED AT 0930 UTC OF 23.05.2021 BASED ON 0600 UTC OF 23.05.2021.

#### **BAY OF BENGAL:**

LATEST SATELLITE IMAGERIES AND OCEAN BUOY OBSERVATIONS INDICATE THAT YESTERDAY'S LOW PRESSURE AREA WHICH BECAME WELL MARKED OVER EASTCENTRAL BAY OF BENGAL IN THE SAME EVENING HAS CONCENTRATED INTO A **DEPRESSION** OVER EAST-CENTRAL BAY OF BENGAL AND LAY CENTRED AT 0600 UTC OF TODAY, THE 23<sup>RD</sup> MAY, 2021 NEAR LATITUDE 16.1°N AND LONGITUDE 90.2°E, ABOUT 560 KM NORTH-NORTHWEST OF PORT BLAIR (43333), 590 KM EAST-SOUTHEAST OF PARADIP (42976), 690 KM SOUTH-SOUTHEAST OF BALASORE (42895) AND 670 KM SOUTH-SOUTHEAST OF DIGHA (42901).

IT IS VERY LIKELY TO MOVE NORTH-NORTHWESTWARDS AND INTENSIFY INTO A **CYCLONIC STORM** BY  $24^{\text{TH}}$  MAY MORNING (AROUND 0000 UTC) AND FURTHER INTO A VERY SEVERE CYCLONIC STORM DURING THE SUBSEQUENT 24 HOURS. IT WOULD CONTINUE TO MOVE NORTH-NORTHWESTWARDS, INTENSIFY FURTHER AND REACH NORTHWEST BAY OF BENGAL NEAR WEST BENGAL AND NORTH ODISHA COASTS BY  $26^{\text{TH}}$  MAY MORNING (AROUND 0000 UTC). IT IS VERY LIKELY TO CROSS NORTH ODISHA - WEST BENGAL BETWEEN PARADIP AND SAGAR ISLANDS BY EVENING (AROUND 1200 UTC) OF  $26^{\text{TH}}$  MAY AS A VERY SEVERE CYCLONIC STORM.

Forecast track and intensity are given in the following table:

Date/Time(UTC)	Position (Lat. ⁰N/ long. ⁰E)	Maximum sustained surfac wind speed (Kmph)	Category of cyclonic disturbance
23.05.21/0600	16.1/90.2	45-55 gusting to 65	Depression
23.05.21/1800	16.6/89.8	55-65 gusting to 75	Deep Depression
24.05.21/0600	17.3/89.6	70-80 gusting to 90	Cyclonic Storm
24.05.21/1880	17.6/89.3	90-100 gusting to 110	Severe Cyclonic Storm
25.05.21/0600	18.2/88.7	120-130 gusting to 145	Very Severe Cyclonic Storm
25.05.21/1800	19.7/88.1	145-155 gusting to 170	Very Severe Cyclonic Storm
26.05.21/0600	21.2/87.4	155-165 gusting to 185	Very Severe Cyclonic Storm
26.05.21/1800	22.0/86.9	100-110 gusting to 120	Severe Cyclonic Storm
27.05.21/0600	23.1/86.0	45-55 gusting to 65	Depression

THE MAXIMUM SUSTAINED WIND SPEED IS 20-25 KNOTS GUSTING TO 35 KNOTS AROUND SYSTEM CENTRE. SEA CONDITION IS ROUGH TO VERY ROUGH. THE ESTIMATED CENTRAL PRESSURE IS 1000 HPA.

PROBABILITY OF CYCLOGENESIS (FORMATION OF DEPRESSION):NIL: 0%, LOW: 1-25%, FAIR: 26-50%, MODERATE: 51-75% AND HIGH: 76-100%

AS PER SATELLITE IMAGERY BASED ON 0600 UTC OF TODAY, THE 23<sup>RD</sup> MAY, THE SYSTEM SHOWS CURVED BAND PATTERN. INTENSITY OF THE SYSTEM IS CHARACTERISED AS T 1.5. BROKEN LOW AND MEDIUM CLOUDS WITH EMBEDDED INTENSE TO VERY INTENSE CONVECTION LAY OVER EASTCENTRAL BAY OF BENGAL (BOB) AND ANDAMAN SEA and NEIGHBOURHOOD, MINIMUM CLOUD TOP TEMPERATURE IS 93°CELCIUS.

## **REMARKS:**


THE MADDEN JULIAN INDEX (MJO) CURRENTLY LIES IN PHASE 5 WITH AMPLITUDE MORE THAN 1 AND WILL CONTINUE IN SAME PHASE TILL 24<sup>TH</sup> MAY. THUS, MJO IS CONDUCIVE FOR ENHANCED CONVECTION OVER THE BAY OF BENGAL (BOB) DURING NEXT 2 DAYS. THE TROPICAL CYCLONE HEAT POTENTIAL (TCHP) IS MORE THAN 100 KJ/CM<sup>2</sup> OVER MAJOR PARTS OF BOB. IT IS SLIGHTLY DECREASING OVER EXTREME NORTH BOB AND ALONG & OFF ANDHRA, ODISHA, WEST BENGAL COASTS. SEA SURFACE TEMPERATURE (SST) IS AROUND 30-31°C OVER MAJOR PARTS OF BOB.

EASTERLY WINDS ARE PREVAILING IN THE UPPER LEVEL. UPPER TROPOSPHERIC RIDGE RUNS ALONG 22.0°N. AN NORTHEAST-SOUTHWEST ORIENTED POSITIVE VORTICITY ZONE 100-120 X10°6 S°1 IS PREVAILING TO THE SOUTH OF SYSTEM CENTRE OVER CENTRAL BOB WITH VERTICAL EXTENSION UPTO 200 HPA LEVEL. VORTICITY HAS INCREASED DURING PAST 24 HOURS. AN EAST-WEST ORIENTED POSITIVE CONVERGENCE ZONE HAS ALSO INCREASED DURING PAST 24 HOURS (30-40 X 10°5 S°1) & LAY TO THE SOUTH OF SYSTEM CENTRE. AN EAST-WEST ORIENTED ZONE OF POSITIVE UPPER LEVEL DIVERGENCE (30-40 X 10°5 S°1) LAY OVER CENTRAL BOB. IT HAS ALSO INCREASED DURING PAST 24 HOURS. MODERATE VERTICAL WIND SHEAR (VWS) (10-20 KTS) IS PREVAILING OVER CENTRAL & NORTH BOB TO THE NORTH OF 15°N AND IS DECREASING BECOMING LOW (5-10 KTS) OVER NORTH BAY OF BENGAL. THE SEA CONDITIONS AND EXISTING ENVIROONMENTAL FEATURES LIKE ENHANCED LOW LEVEL VORTICITY, LOWER LEVEL CONVERGENCE, EQUATORWARD & POLEWARD OUTFLOW, MODERATE VERTICAL WIND SHEAR LED TO INTENSIFICATION OF THE SYSTEM INTO A DEPRESSION AT 0600 UTC OF 23<sup>RD</sup> MAY.

MOST OF THE NUMERICAL MODELS INCLUDING IMD GFS, NCEP GFS, ECMWF AND NCUM ARE UNANIMOUSLY INDICATING NORTH-NORTHWESTWARD MOVEMENT TOWARDS WEST BENGAL AND ADJOINING NORTH ODISHA COASTS. MODELS AND RAPID INTENSIFICATION OF SYSTEM UPTO VERY SEVERE CYCLONIC STORM CATEGORY. CONSIDERING THE MEAN MODEL GUIDANCE, THE SYSTEM IS EXPECTED TO REACH NORTH BAY OF BENGAL NEAR WEST BENGAL AND ADJOINING NORTH ODISHA & BANGLADESH COASTS AROUND 26TH MAY MORNING. IT IS VERY LIKELY TO CROSS WEST BENGAL AND ADJOINING NORTH ODISHA COASTS AROUND EVENING OF 26TH MAY.

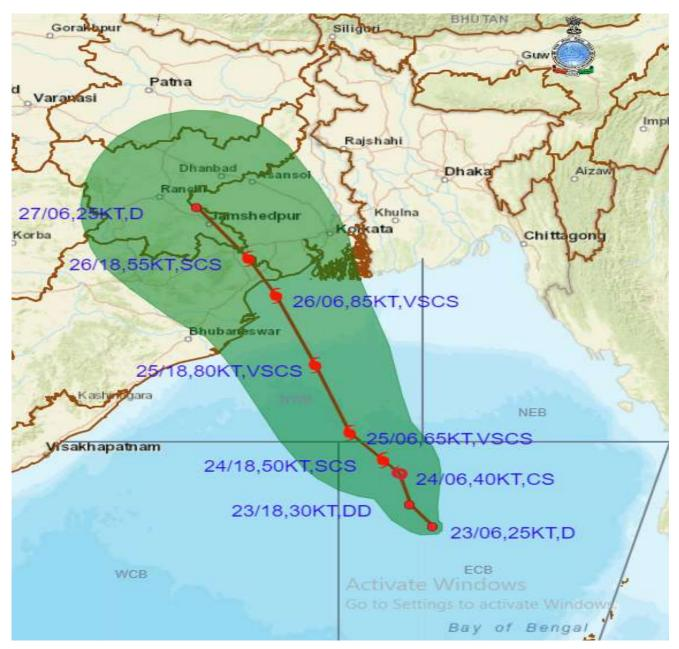
IN VIEW OF ABOVE, IT IS INFERRED THAT THE SYSTEM IS VERY LIKELY TO MOVE NORTH-NORTHWESTWARDS AND INTENSIFY INTO A **CYCLONIC STORM** BY  $24^{\text{TH}}$  MAY MORNING (AROUND 0000 UTC) AND FURTHER INTO A VERY SEVERE CYCLONIC STORM DURING THE SUBSEQUENT 24 HOURS. IT WOULD CONTINUE TO MOVE NORTH-NORTHWESTWARDS, INTENSIFY FURTHER AND REACH NORTHWEST BAY OF BENGAL NEAR WEST BENGAL AND NORTH ODISHA COASTS BY  $26^{\text{TH}}$  MAY MORNING (AROUND 0000 UTC). IT IS VERY LIKELY TO CROSS NORTH ODISHA - WEST BENGAL BETWEEN PARADIP AND SAGAR ISLANDS BY EVENING (AROUND 1200 UTC) OF  $26^{\text{TH}}$  MAY AS A VERY SEVERE CYCLONIC STORM.

(SUNITHA DEVI S) SCIENTIST-F, RSMC NEW DELHI





# OBSERVED AND FORECAST TRACK ALONGWITH CONE OF UNCERTAINITY OF DEPRESSION OVER EASTCENTRAL BAY OF BENGAL BASED ON 0600 UTC OF 23RD MAY, 2021



DATE/TIME IN UTC IST=UTC + 0530

L: LOW PRESSURE AREA

WML: WELL MARKED LOW PRESSURE AREA


D: DEPRESSION (17-27 KT)

DD: DEEP DEPRESSION (28-33 KT) CS: CYCLONIC STORM (34-47 KT) SCS: SEVERE CYCLONIC STORM (48-63KT)

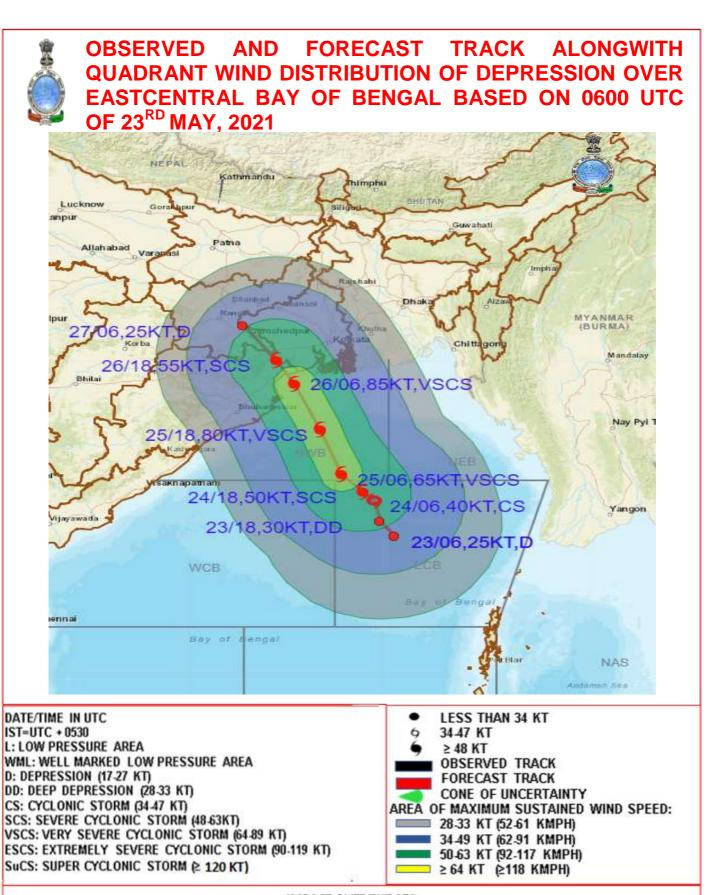
VSCS: VERY SEVERE CYCLONIC STORM (64-89 KT)

ESCS: EXTREMELY SEVERE CYCLONIC STORM (90-119 KT)

SuCS: SUPER CYCLONIC STORM (≥ 120 KT)



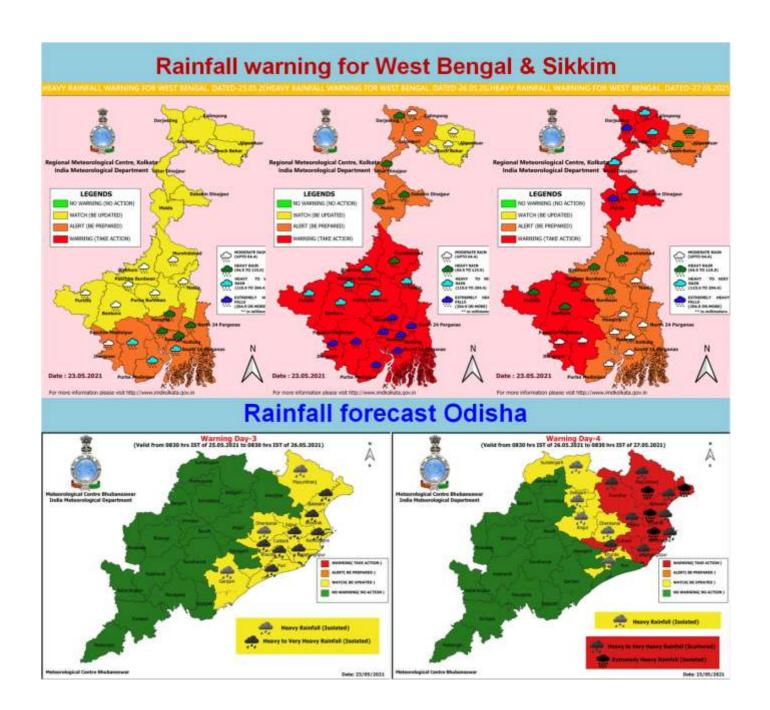
PROBABILITY OF CYCLOGENESIS (FORMATION OF DEPRESSION):NIL: 0%, LOW: 1-25%, FAIR: 26-50%, MODERATE: 51-75% AND HIGH: 76-100%

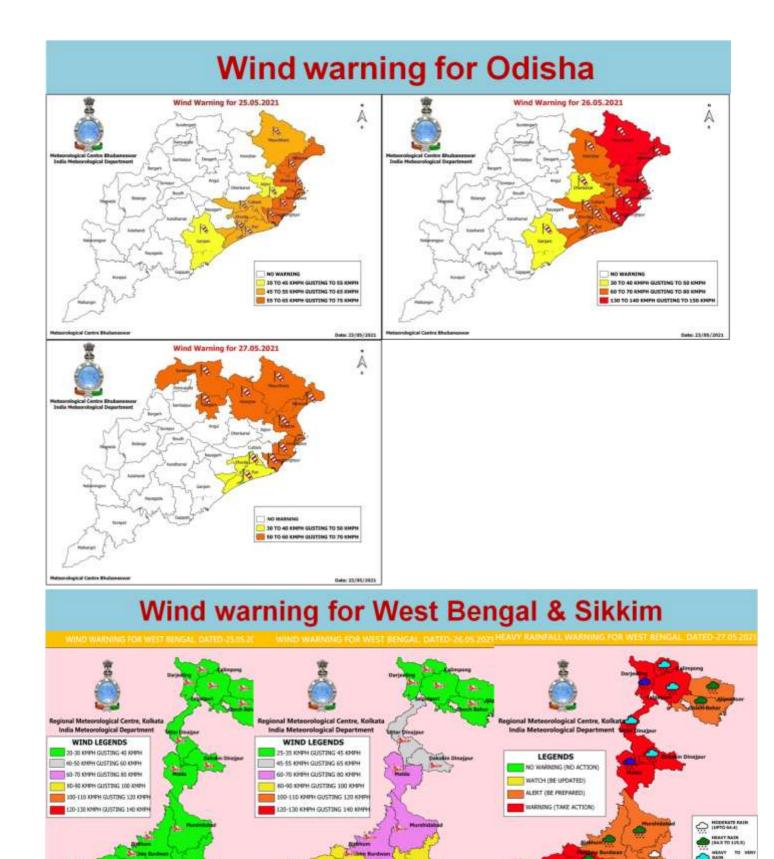


IMPACT OVER THE SEA				
MSW (knot/kmph)	Impact	Action		
28-33 (52-61)	Very rough seas	Total suspension of fishing operations		
34-49 (62-91)	High to very high seas	Total suspension of fishing operations		
50-63 (92-117)	Very high seas	Total suspension of fishing operations		
≥ 64 (≥118)	Phenomenal	Total suspension of fishing operations		

PROBABILITY OF CYCLOGENESIS (FORMATION OF DEPRESSION):NIL: 0%, LOW: 1-25%, FAIR: 26-50%, MODERATE: 51-75% AND HIGH: 76-100%

This is a guidance Bulletin for the WMO/ESCAP Panel Member countries,. Please visit respective National websites for Country specific Bulletins





PROBABILITY OF CYCLOGENESIS (FORMATION OF DEPRESSION):NIL: 0%, LOW: 1-25%, FAIR: 26-50%, MODERATE: 51-75% AND HIGH: 76-100%

This is a guidance Bulletin for the WMO/ESCAP Panel Member countries,. Please visit respective National websites for Country specific Bulletins